

RECORD OF TITLE UNDER LAND TRANSFER ACT 2017

Search Copy



IdentifierHBA1/1250Land Registration DistrictHawkes BayDate Registered06 July 1962 12:00 am

Type Deed of easement under s60 Land Act 1948

Area 94.6459 hectares more or less

Legal Description Section 33-34 Block II Moeangaiangi

Survey District

Registered Owners Her Majesty the Queen

Interests







Part-Cancelled

Identifier HBF4/1448

Land Registration District Hawkes Bay
Date Issued 10 June 1975

Prior References

HBE2/931 HBF1/1037 HBF1/1038

Estate Fee Simple

Area 97.7350 hectares more or less
Legal Description Lot 1 Deposited Plan 13713

Registered Owners

Spring Valley Holdings Limited

Interests

Subject to Section 59 Land Act 1948 (affects part formerly Section 36 Block II Moeangiangi Survey District)

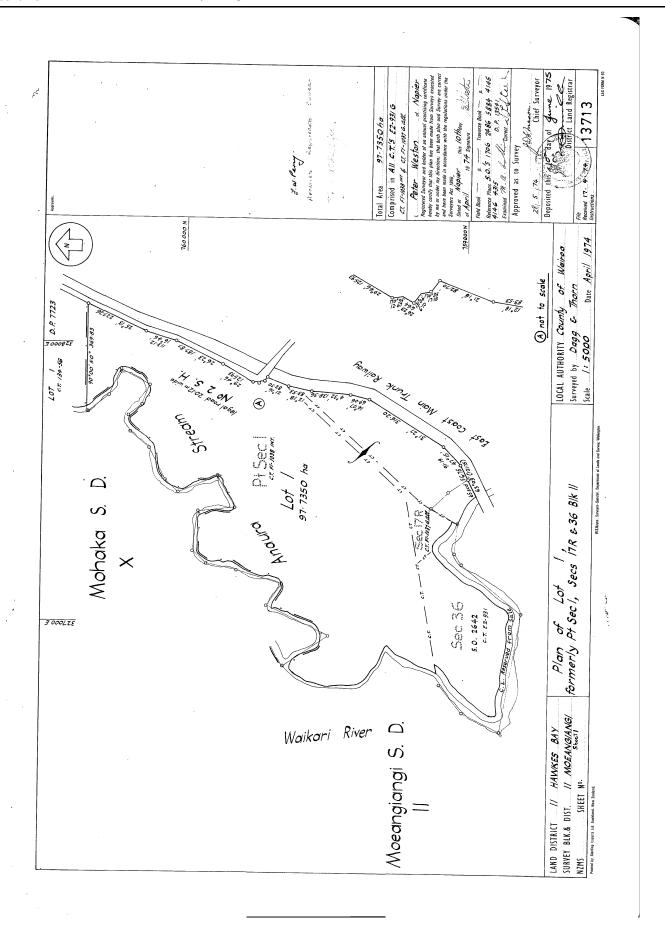
350021.1 Gazette Notice taking part within land containing 270m² for road - 17.4.1978 at 9.23 am

8205260.1 Mortgage to Bank of New Zealand - 24.6.2009 at 3:05 pm

11602178.1 Compensation Certificate pursuant to Section 19 Public Works Act 1981 by Her Majesty the Queen - 7.11.2019 at 3:47 pm

12277048.1 Compensation Certificate pursuant to Section 19 Public Works Act 1981 by Her Majesty the Queen - 26.10.2021 at 9:47 am

Transaction ID 228499 *Client Reference* 310203918 230.0102









Identifier HBG3/1433 Part-Cancelled

Land Registration District Hawkes Bay

Date Issued 20 December 1976

Prior References

HBB2/741 HBF1/1036

Estate Fee Simple

Area 427.6918 hectares more or less

Legal Description Lot 1 Deposited Plan 14820 and Part Lot 1

Deposited Plan 13541

Registered Owners

Richard Lee Land Holdings Limited

Interests

Subject to Section 36 (4) Counties Amendment Act 1961

Subject to Section 59 Land Act 1948 (affects part)

Subject to Section 315 Land Act 1924 (affects part)

Subject to a right to convey water and electricity over part created by Transfer 333853.8 - 20.12.1976

The easements created by Transfer 333853.8 are subject to Section 37 (1) (a) Counties Amendment Act 1961

358507.1 Gazette Notice taking parts containing together 1761m² for road - 17.11.1978 at 9.45 am

459365.2 Mortgage to Mary Lee - 6.3.1986 at 10:31 am

5469608.2 Mortgage to The National Bank of New Zealand Limited - 27.1.2003 at 9:00 am

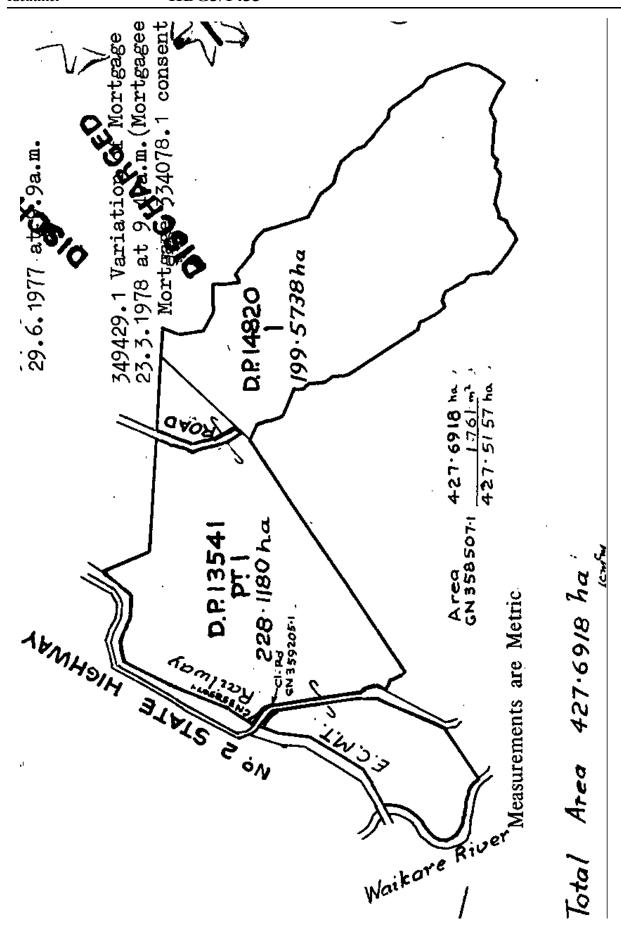
5469608.3 Mortgage Priority Instrument making Mortgages 5469608.2 and 459365.2 first and second and mortgages respectively - 27.1.2003 at 9:00 am

6063508.2 Variation of Mortgage 5469608.2 - 2.7.2004 at 9:00 am

11602176.1 Compensation Certificate pursuant to Section 19 Public Works Act 1981 by Her Majesty the Queen - 7.11.2019 at $3:\!47~\mathrm{pm}$

12232289.1 Compensation Certificate pursuant to Section 19 Public Works Act 1981 by Her Majesty The Queen - 1.9.2021 at 12:57 pm

Transaction ID 228499 *Client Reference* 310203918 230.0102









Identifier HBP2/890

Land Registration District Hawkes Bay
Date Issued 21 October 1991

Prior References

HBJ1/419

Estate Fee Simple

Area 96.2926 hectares more or less

Legal Description Part Section 34 Survey Office Plan 2516

and Section 41 Survey Office Plan 6201 and Section 33 Survey Office Plan 2516

Registered Owners

Christopher Morris Torr, Dianne Ellanor Torr, Stephen Hugh Orr Reaney and Stephen Alexander Greer

Interests

Subject to water and pipe line rights created by Deed A1/1250 (affects Section 33 SO 5770)

Subject to water and pipe line rights created by Transfer 172393 (affects Section 33 SO 5770)

Subject to Part IV A Conservation Act 1987

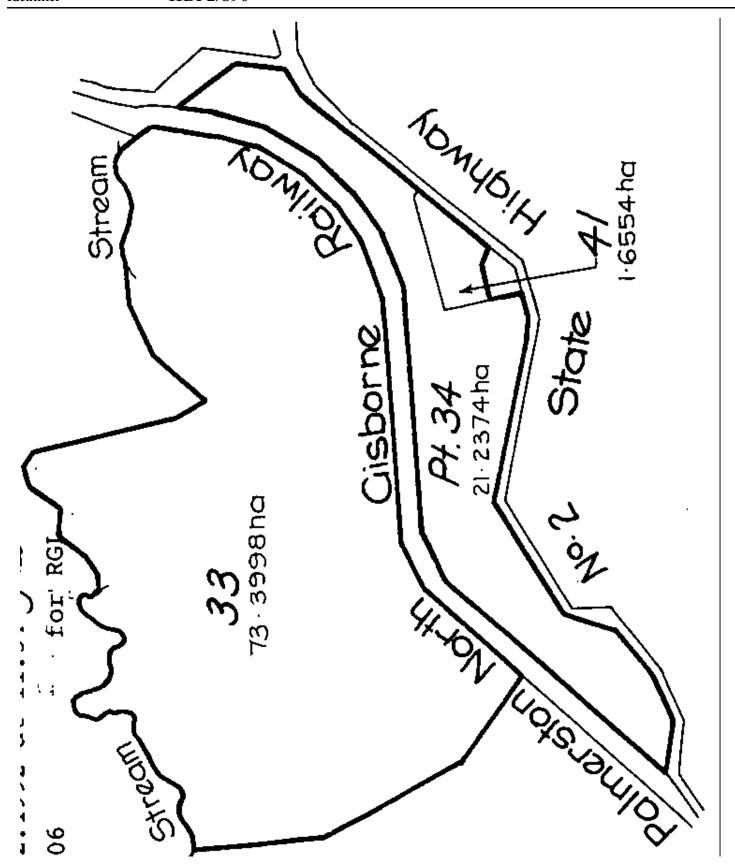
Subject to Section 11 Crown Minerals Act 1991

5144268.5 Mortgage to The National Bank of New Zealand Limited - 28.1.2002 at 9:00 am

7745594.1 Variation of Mortgage 5144268.5 - 11.3.2008 at 9:00 am

11602162.1 Compensation Certificate pursuant to Section 19 Public Works Act 1981 by Her Majesty the Queen - 7.11.2019 at $3:46~\mathrm{pm}$

12245242.1 Compensation Certificate pursuant to Section 19 Public Works Act 1981 by Her Majesty the Queen - 16.9.2021 at 1:48 pm





Search Copy



Identifier HBP4/388

Land Registration District Hawkes Bay
Date Issued 12 August 1993

Prior References

HB167/119 HBM4/577 HBM4/578

Estate Fee Simple

Area 24.1585 hectares more or less
Legal Description Lot 1 Deposited Plan 23291

Registered OwnersDavid Stuart Wallace

Interests

Subject to Section 8 Atomic Energy Act 1945

Subject to Section 3 Geothermal Energy Act 1953

Subject to Part IV A Conservation Act 1987

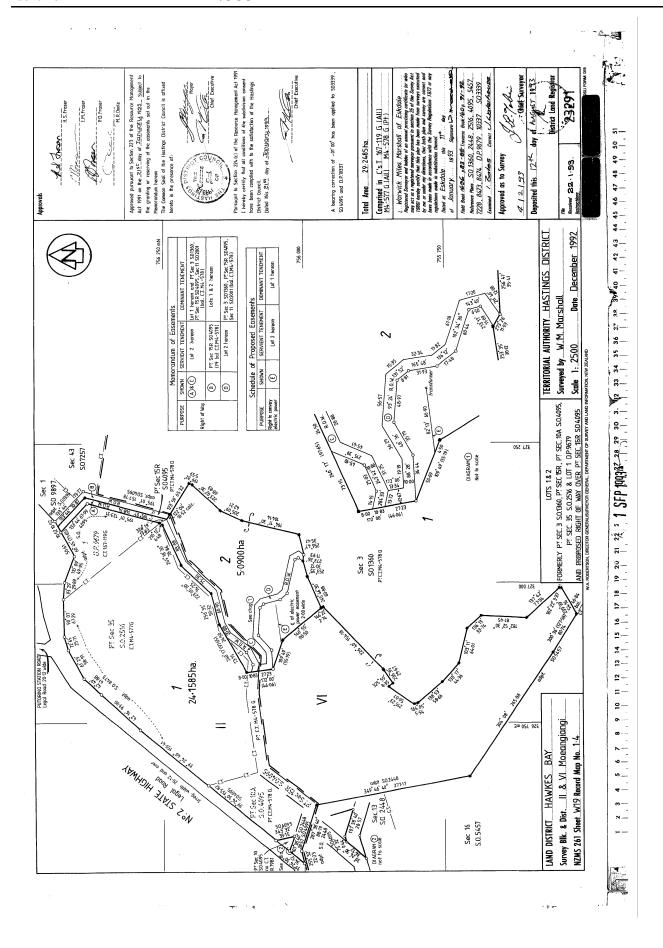
Subject to Section 11 Crown Minerals Act 1991

Appurtenant hereto is a right of way and a right to convey electric power specified in Easement Certificate 603371.4 - 3.3.1994 at 11.46 am

Some of the easements specified in Easement Certificate 603371.4 are subject to Section 243 (a) Resource Management Act 1991 (see DP 23291)

Appurtenant hereto is a right of way and a right to take water and convey water created by Transfer 603371.5 - 3.3.1994 at 11.46 am

Some of the easements created by Transfer 603371.5 are subject to Section 243 (a) Resource Management Act 1991 8474105.3 Mortgage to Westpac New Zealand Limited - 11.5.2010 at 3:30 pm









Identifier HBV4/130

Land Registration District Hawkes Bay
Date Issued 14 February 1997

Prior References HBA2/420

Estate Fee Simple

Area 62.3110 hectares more or less
Legal Description Lot 1 Deposited Plan 25330

Registered Owners

Benjamin Mackintosh and Kristin Daniele Rachel Mackintosh

Interests

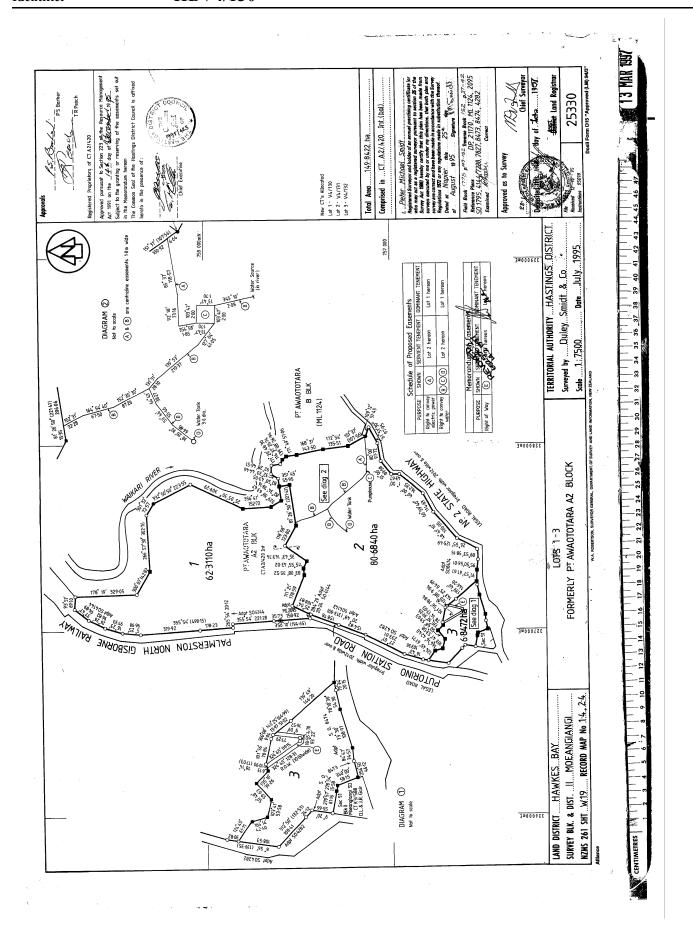
Appurtenant hereto is a right to convey water specified in Easement Certificate 656368.3 - 16.5.1997 at 3.33 pm

Appurtenant hereto is an electricity right and water right specified in Easement Certificate 658704.3 - 10.7.1997 at 2.32 pm

11602170.1 Compensation Certificate pursuant to Section 19 Public Works Act 1981 by Her Majesty the Queen
7.11.2019 at 3:47 pm

 $12217784.1\ Compensation\ Certificate\ pursuant\ to\ Section\ 19\ Public\ Works\ Act\ 1981\ by\ Her\ Majesty\ the\ Queen-\\ 13.8.2021\ at\ 8:40\ am$

12497451.4 Mortgage to ASB Bank Limited - 11.7.2022 at 1:51 pm









Identifier HBV4/132

Land Registration District Hawkes Bay
Date Issued 14 February 1997

Prior References

HBA2/420

Estate Fee Simple

Area 6.8472 hectares more or less
Legal Description Lot 3 Deposited Plan 25330

Registered Owners

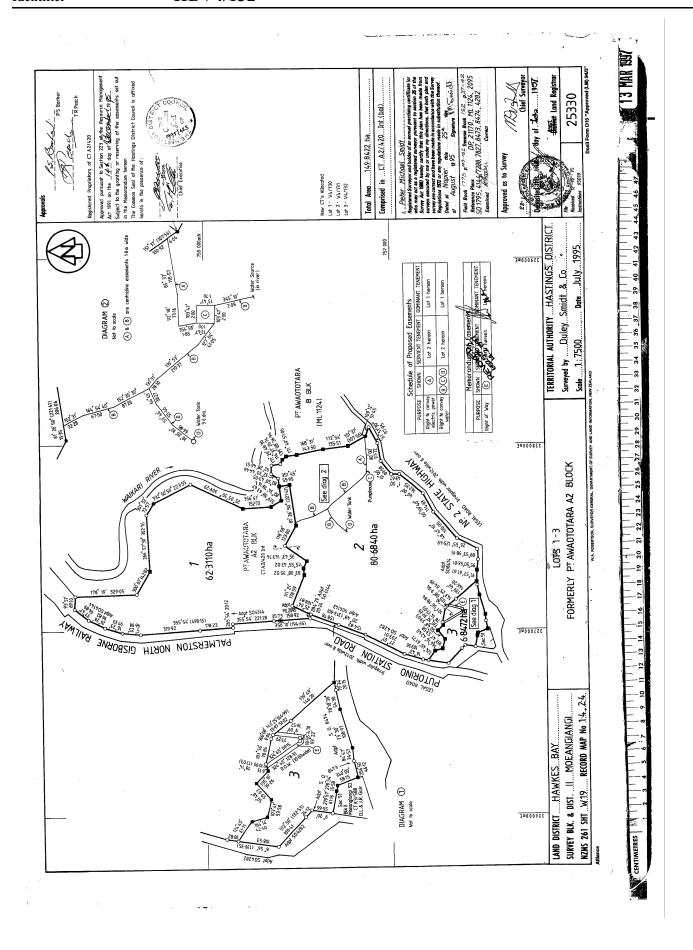
Christopher Morris Torr, Dianne Ellanor Torr, Stephen Hugh Orr Reaney and Stephen Alexander Greer

Interests

10074574.1 Mortgage to ANZ Bank New Zealand Limited - 29.5.2015 at 4:17 pm

11602162.1 Compensation Certificate pursuant to Section 19 Public Works Act 1981 by Her Majesty the Queen - 7.11.2019 at $3:46~\mathrm{pm}$

12245242.1 Compensation Certificate pursuant to Section 19 Public Works Act 1981 by Her Majesty the Queen - 16.9.2021 at $1:\!48~\mathrm{pm}$









Identifier HBW2/409

Land Registration District Hawkes Bay

Date Issued 21 May 1998

Prior References

HBV4/131

Estate Fee Simple

Area 72.3710 hectares more or less
Legal Description Lot 1 Deposited Plan 26609

Registered Owners

Christopher Morris Torr, Dianne Ellanor Torr, Stephen Hugh Orr Reaney and Stephen Alexander Greer

Interests

Subject to a right to convey water over parts marked B and D on DP 25330 specified in Easement Certificate 658704.3 - 10.7.1997 at 2.32 pm

Appurtenant hereto are rights to convey water and convey electricity specified in Easement Certificate 671085.2 - 21.5.1998 at 2.23 pm

5144268.5 Mortgage to The National Bank of New Zealand Limited - 28.1.2002 at 9:00 am

7745594.1 Variation of Mortgage 5144268.5 - 11.3.2008 at 9:00 am

11602162.1 Compensation Certificate pursuant to Section 19 Public Works Act 1981 by Her Majesty the Queen -7.11.2019 at 3:46 pm

12245242.1 Compensation Certificate pursuant to Section 19 Public Works Act 1981 by Her Majesty the Queen - 16.9.2021 at 1:48 pm

